YCFC&WCD BOARD OF DIRECTORS

July 5, 2022



Adoption of the June 7, 2022 Regular Board Meeting Minutes

Open Forum

Guest introductions, unscheduled appearances and opportunity for public comment on non-agenda items

Adding Items to the Posted Agenda

Utilizing Excess Storm Flows for Groundwater Recharge on Agricultural Lands



- Executive Order B-36-15 and B-39-17
- Coordination with DWR, USBR, CDFW, and CVRB
- Delta must be in excess
- Flows at Yolo gauge > 50 cfs
- Diversions allowed through 4/30

Year	Diversion Days	Stormwater Diversion for Groundwater Recharge (AF)
2016	39	11,128
2017	41	6,210
2018*	0	0
2019	30	3,745
2020*	0	0
2021*	0	0
2022*	0	0

WINTERS

WOODLAND

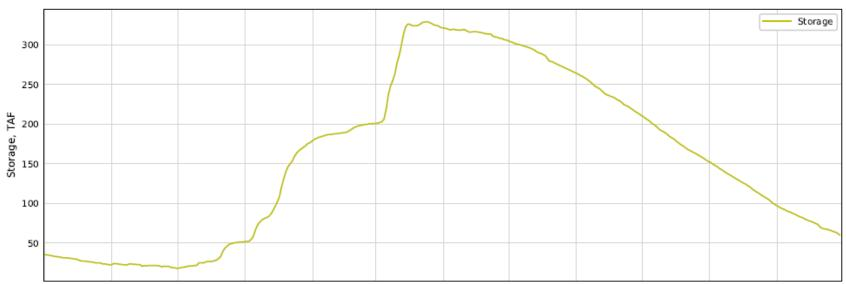
* Limited rainfall and lack of excess storm flows.



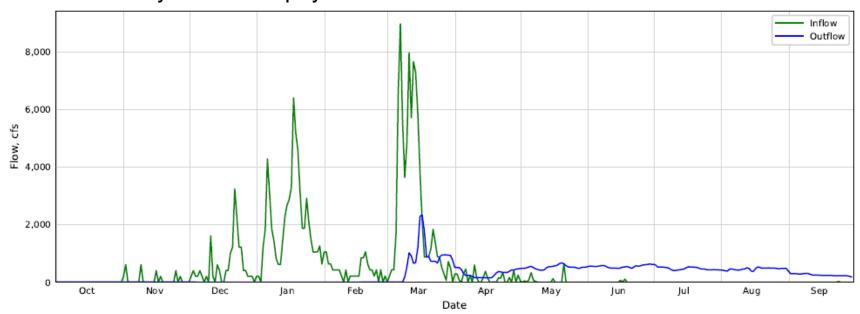


Clear Lake Reservoir Operations





Diverted 11,128 AF over 39 days at the Capay Dam

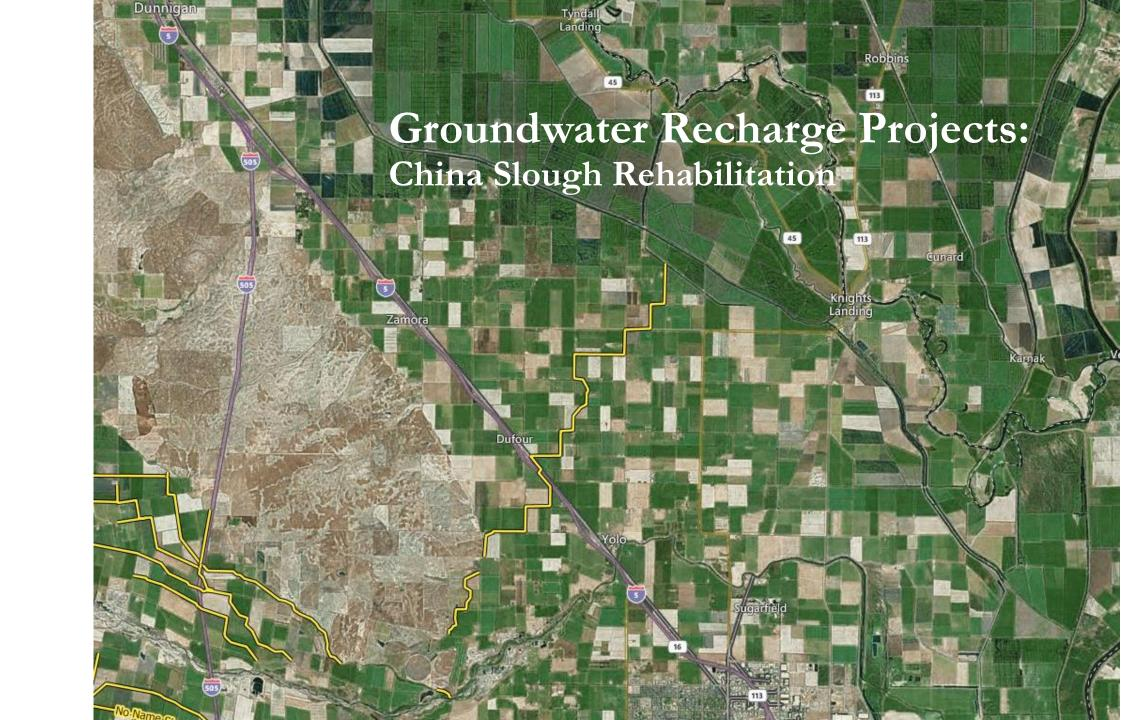


Additional Project Components

- Water Availability Analysis for Long-Term Winter Water Right
 - Delta in Excess Flow Threshold to Determine "Fish Excess Flows"
- Improvements to Canal System to Enhance Storm Deliveries
 - Optimization of Conveyance between Canal System and Sloughs
 - Monitoring/Tracking in Slough System
- Enhancement/Expansion of Acacia Canal to Promote China Slough Rehabilitation

Groundwater Recharge Projects: China Slough Rehabilitation







SEEKING FARMERS

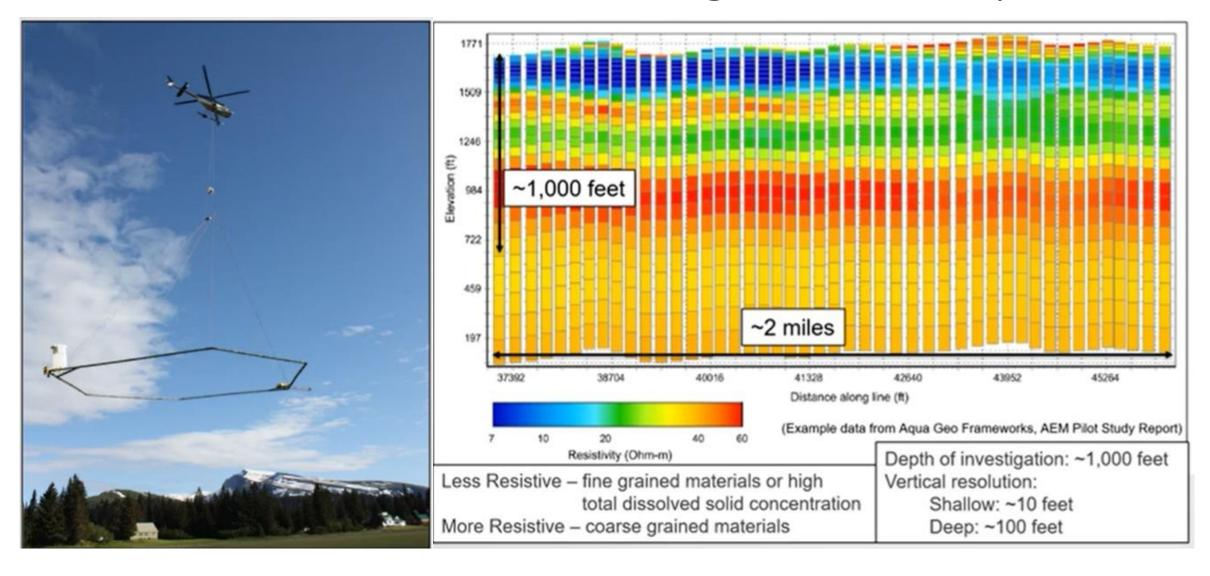
HELP SAVE BIRDS BY FLOODING YOUR FIELDS AND GET PAID TO DO IT!

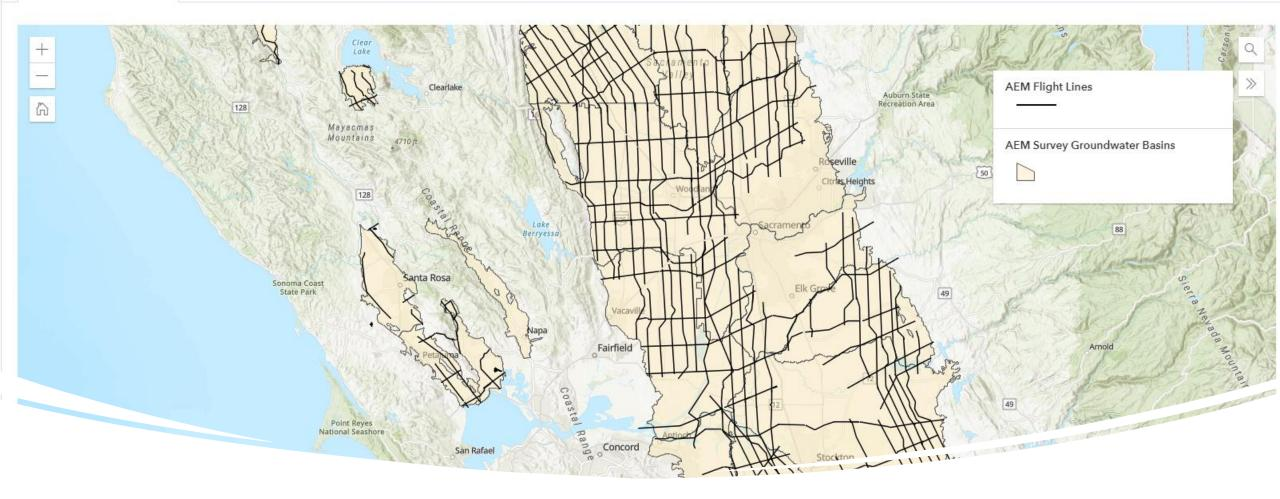
Short-term flooding for the Multi-Benefit Groundwater Recharge Program

The program pays farmers to flood their fields for groundwater recharge and short-term wetland habitat for migratory birds. This multi-benefit practice is done in the course of normal farming operations on a variety of crops. For more information, visit our website at BirdReturns.org.

Applications accepted on a rolling basis!


DWR's Airborne Electromagnetic Survey





DWR's Airborne Electromagnetic Survey

- AEM Survey Completed in Yolo County April 2022
- AEM flight line map can be found at: https://data.cnra.ca.gov/dataset/aem/resource/8a020073-20e4-4feb-9271-fe8f76c99a85
- Flight paths will have a density of approximately 2 miles x 8 miles
- Data expected to be available March 2023



Sustainable Groundwater Management Funding

- DWR is administering more than \$350M in Planning and Implementation funding including, but not limited to:
 - GSP update activities and filling data gaps
 - Outreach and engagement efforts
 - Project development, planning, and construction
- Round 1 Awards Announced May 2, 2022
 - ~\$150M for Award to the COD Basins (~\$7.6M per basin)
- Round 2 Opens Late 2022/Early 2023
 - ~\$200M for Award to all High/Medium Priority Basins
 - Traditional Competitive Process (\$10M per basin)
- More information on the <u>SGM Grant funding</u> on our website

USDA
Agricultural Research Service
Sustainable Agricultural Water Systems Unit

Directors' Reports

Report on Meetings and Conferences Attended During the Prior Month on Behalf of the District

- i. YSGA Workshops
- ii. NCWA Board of Directors Meeting / Water Coordination and Bay-Delta Task Force Meetings

Attorney's Reports

Report on Legal Matters of Concern to the District

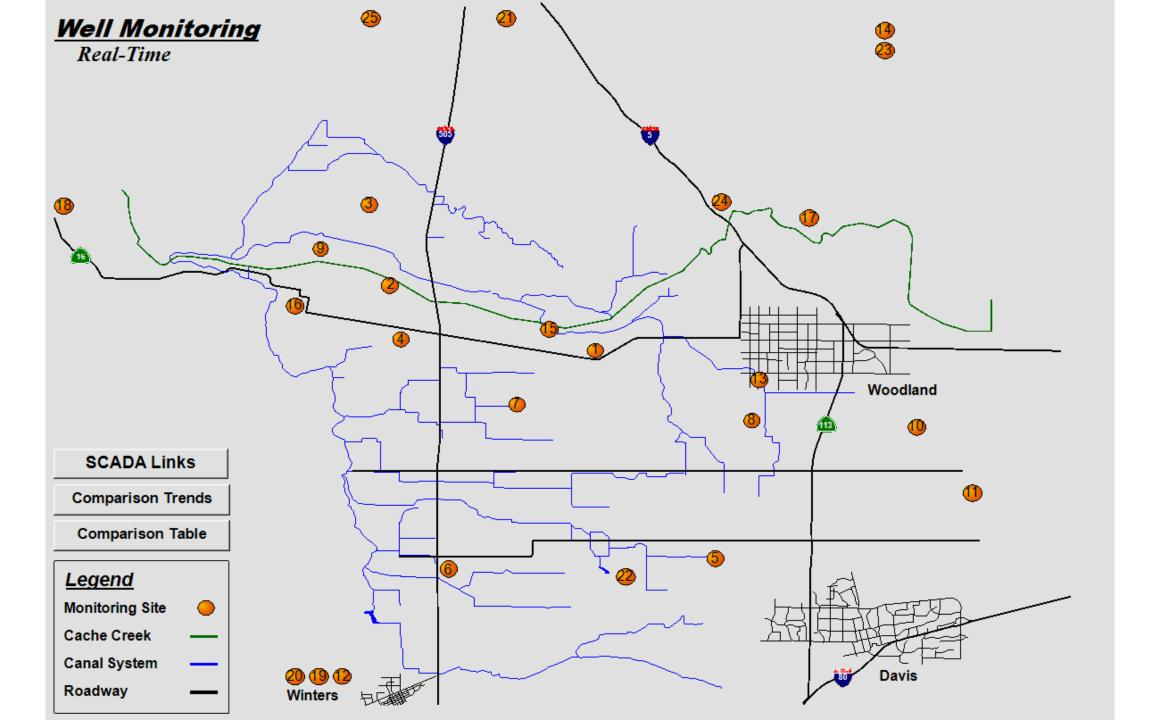
- Welcome Kristin Peer
- Report of Bills of Interest

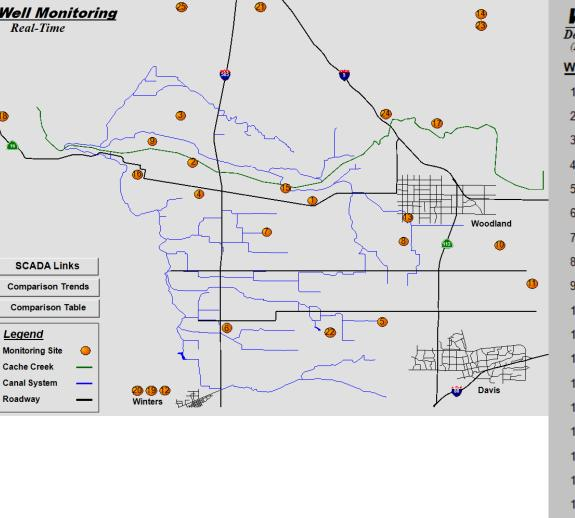
General Manager's Report

- Water Conditions Report
- Financial Report Summary
- Capital Improvement Program
- General Activities
- YSGA Update
- Upcoming Events

Current Water Conditions (07-05-22)

	Elevation	<u>Available</u>	2021
Clear Lake			
July 5	-0.70'	0 AF	-0.35' (0 AF)
June 5	-0.12'	0 AF	
 Total Loss 	-0.58'	0 AF	
Indian Valley Reservoir			
July 5	1,393.24'	49,210 AF	1,362.84' (20,360 AF)
June 5	1,394.04'	50,260 AF	
 Total Loss 	-0.70'	-1,050 AF	





lell	Mo	nite	orin	g
th to U	Vator H	istorical	Comm	reicon

SCADA Links

Well Map

Select Date

07/05

<u>Δ 2015</u> - 2022

> -23.3 -1.9 -9.0 -2.6 -7.7

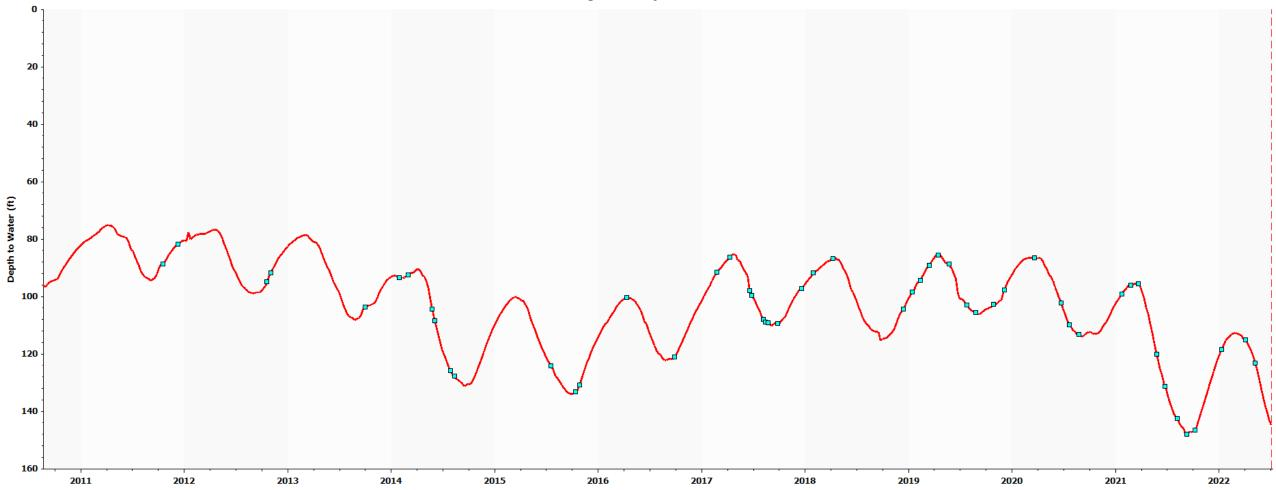
-3.4 -4.6

-5.9

-3.9

lanth														
Depth to Water Historical Comparison (Daily Average DTW in feet)											Δ 2021			
Vell	<u>2010</u>	2011	2012	2013	2014	2015	2016	2017	2018	2019	2020	2021	2022	- 2022
1.	91.9	85.9	92.5	100.2	120.3	122.3	115.8	101.6	103.9	103.5	106.6	135.9	145.6	-9.8
2.	36.0	39.1	48.8	51.9	57.2	48.6	49.2	29.2	33.1	29.0	31.6	39.6	50.5	-10.9
3.		38.9	44.1	50.1	78.7	75.0	60.6	37.9	43.0	36.7	42.8	63.8	83.9	-20.1
4.		31.0	36.4	50.9	66.9	66.0	53.7	39.3	34.6	31.7	36.2	55.4	68.6	-13.2
5.		14.6	15.3	18.5	32.2	33.5	36.4	20.7	28.4	15.8	21.6	33.3	41.3	-7.9
6.			58.9	60.1	88.0	82.1	63.6	45.2	51.0	39.0	43.5	64.6	81.5	-16.9
7.					32.2	41.7	26.7	17.3	19.5	16.1	23.3	41.1	45.1	-4.0
8.					94.8	93.0	85.9	66.2	73.8	56.4	66.0	89.0	97.5	-8.5
9.					69.9	67.8	56.9	40.2	44.2	39.4	44.3	58.0	73.7	-15.7
10.						134.1	116.8	55.8	103.4	65.7	100.1	124.8	138.0	-13.2
11.						33.7	28.4	17.0	23.4	16.3	25.1	31.6	35.3	-3.7
12.										117.8	131.3	140.1	154.6	-14.5
13.									124.6	88.6	109.4	136.8	141.6	-4.8
14.										8.8	10.0	13.2	12.4	.0
15s.									39.7	34.5	37.5	51.5	49.0	2.5
15d.									155.8	136.9	146.1	226.9	269.4	-42.5
16.										33.1	40.2	46.2	55.8	-9.5
17.										20.4	23.0	31.9	35.3	-3.4
18.										48.9	67.5	101.6	86.0	15.6
19.										170.6	176.4	191.1	203.6	-12.5
20.										199.3	199.2	199.1	198.7	.4
21.											125.9	135.7	142.2	-6.5
22.												115.8	124.3	-8.4
23.												98.5	86.7	11.802
24.													84.9	
25.													102.3	

1. HQ Well Depth to Water



Depth to Water

6/5/21: 124.8 feet 7/5/21: 134.9 feet

 Δ -10.1 feet

Depth to Water

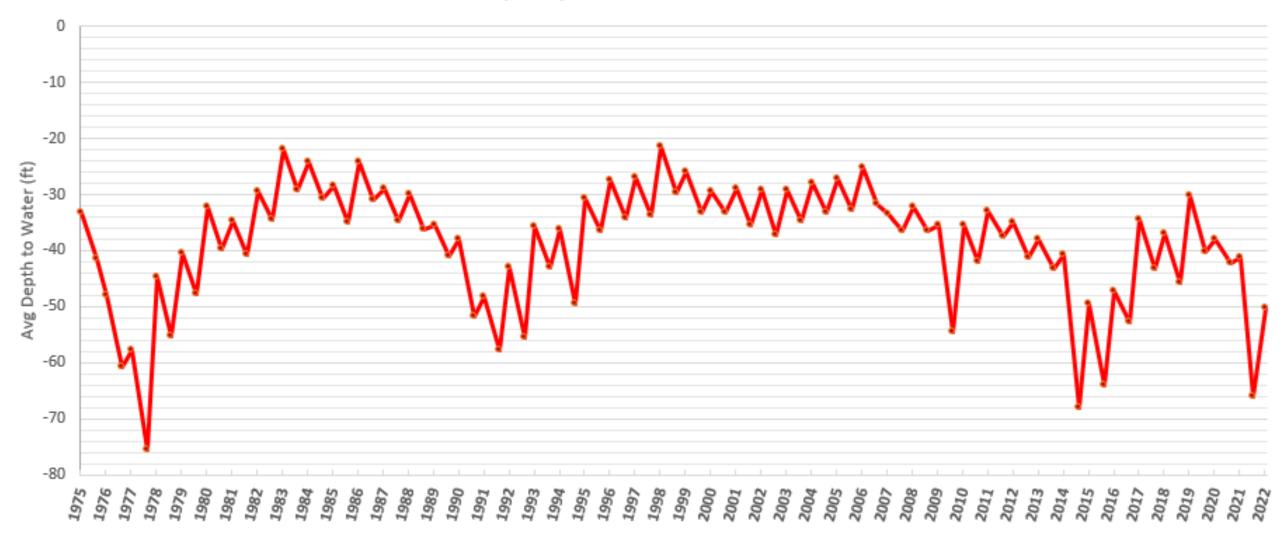
6/5/22: 134.8 feet

7/5/22: 145.6 feet

 Δ -10.8 feet

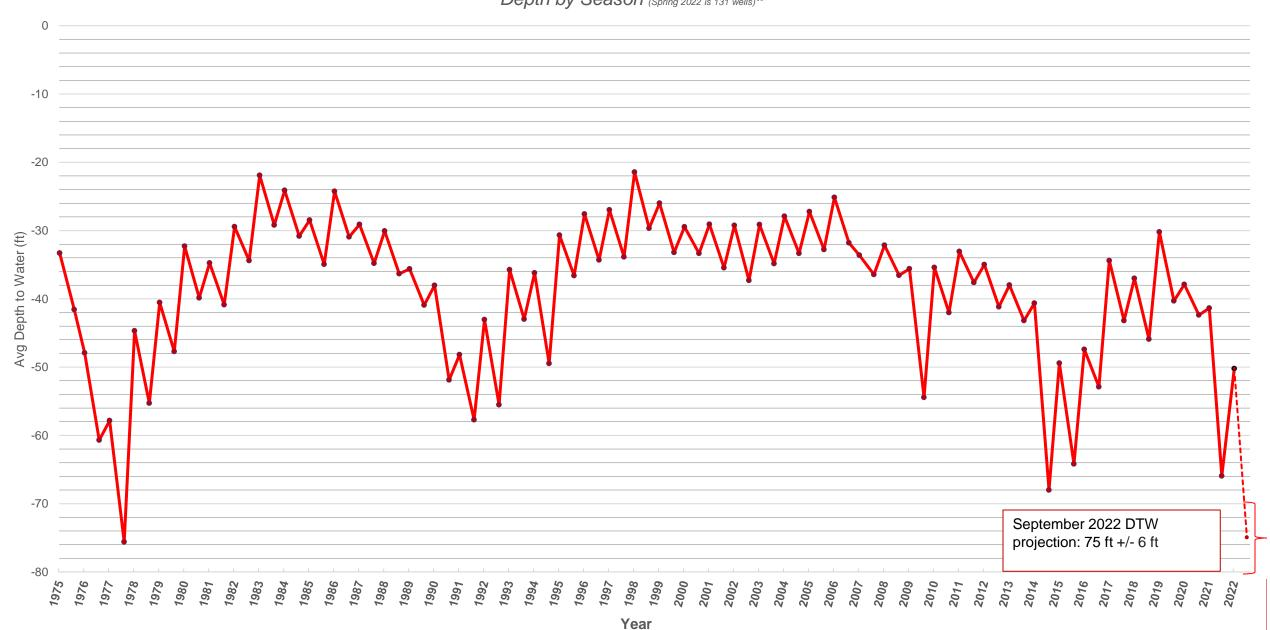
YCFCWCD Average Groundwater

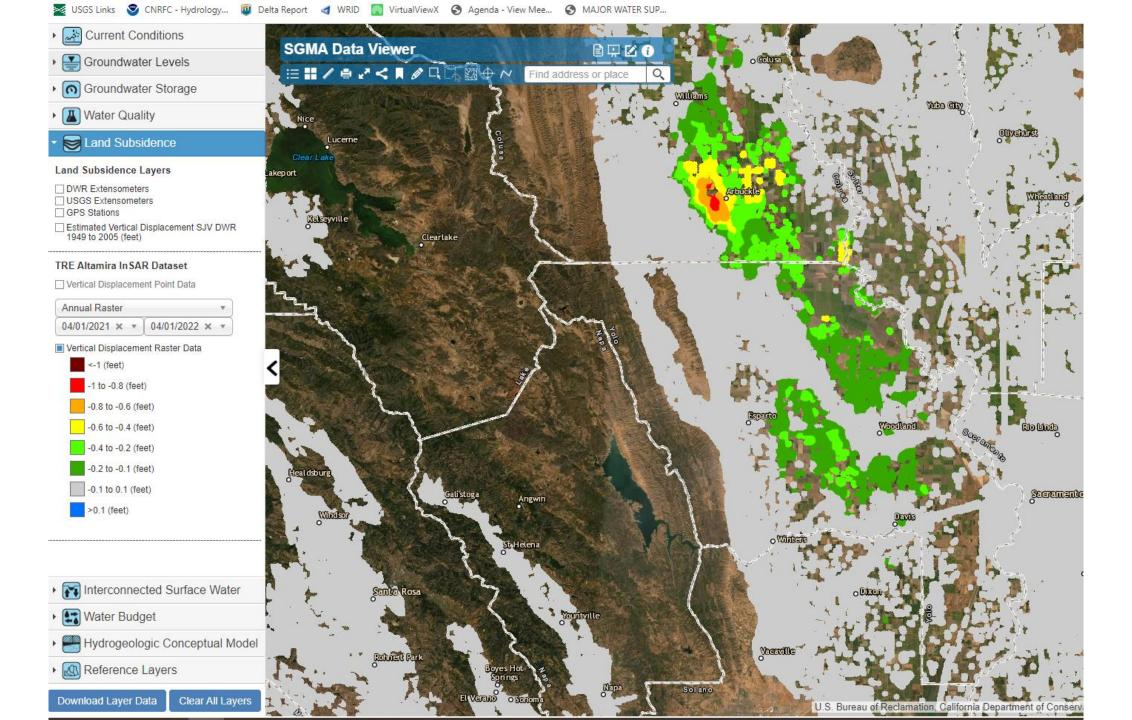
Depth by Season (Spring 2022 is 131 wells)**



YCFCWCD Projected Average Groundwater

Depth by Season (Spring 2022 is 131 wells)**





Curtailments Expanded throughout the Delta Watershed

From the State Water Resources Control Board:

This email contains important information about the curtailment status of water rights and claims of right within the Sacramento-San Joaquin Delta (Delta) watershed pursuant to Initial Orders Imposing Water Right Curtailment and Reporting Requirements in the Delta Watershed (Order for water rights/claims under 5,000 acre-feet and Order for water rights/claims over 5,000 acre-feet).

The following water rights are curtailed, effective June 8, 2022, unless and until the State Water Board advises that this determination has been updated:

- 1. Water rights and claims on the following Sacramento River tributaries:
 - Post-1914 appropriative water rights and pre-1914 appropriative water right claims in the <u>Putah Creek</u> subwatershed outside of the Legal Delta with a priority date of 1850 or later;
 - 2. Post-1914 appropriative water rights and pre-1914 appropriative water right claims in the <u>Cache Creek</u> subwatershed with a priority date of 1859 or later;
 - Post-1914 appropriative water rights in the <u>Bear River</u> subwatershed with a priority date of 1942 or later;
 and
 - 4. Post-1914 appropriative water rights in the <u>Stony Creek</u> subwatershed with a priority date of 1957 or later.

The above curtailments consider the following technical and policy inputs to the Water Unavailability Methodology for the Delta Watershed (methodology):

- 1. Reimposition of curtailments based on the subwatershed-scale analysis. As opportunities to divert limited snowmelt pass, the Deputy Director for Water Rights has determined in the exercise of his discretion under section 876.1, subdivision (d) of the Drought Emergency Regulation that the curtailments imposed today will account for both local water unavailability in headwater subwatersheds and watershed-wide conditions.
- 2. Modification of demands for water rights and claims associated with contractual agreements with the U.S. Bureau of Reclamation (Reclamation) and the California Department of Water Resources. Sacramento River Settlement Contractor and Feather River Contractor demands were reduced consistent with contractual agreements applicable this year and San Joaquin River Exchange Contractor demands were increased to account for demands for San Joaquin River water due to reduced deliveries of water from the Sacramento River watershed provided by Reclamation.
- 3. No curtailment of rights and claims within the Legal Delta. In coordination with the Office of the Delta Watermaster, Division of Water Rights staff are in the process of updating several technical assumptions regarding water unavailability within the Legal Delta. Pending completion of those updates, rights and claims within the Legal Delta will not be curtailed pursuant to the Drought Emergency Regulation. Term 91 curtailments will continue to apply to rights within the Legal Delta containing Term 91.

The above curtailments factor in estimated agricultural and municipal return flows based on <u>CalSim</u> 3 results for 1976 and reduced demands associated with Central Valley Project and State Water Project exports from the Delta under the State Water Board's April 4, 2022 Order Approving Temporary Urgency Changes to Water Right License and Permit Terms Relating to Delta Water Quality.

https://mavensnotebook.com/2022/06/07/this-just-in-curtailments-expanded-through-out-the-delta-watershed/

Preliminary Financial Report

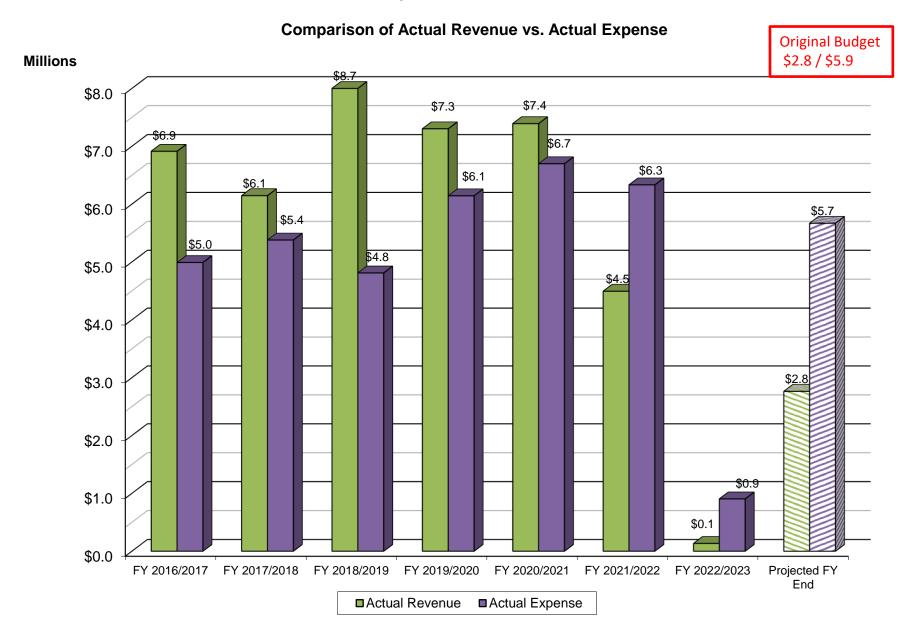
Highlights as of June 30, 2022

Preliminary Budget Summary as of 06/30/2022

Key Revenue Drivers	Year-to-Date	Budget	Difference	
Agricultural Water Sales	\$21,000	\$84,500	(\$63,500)	
Non-Agricultural (M&I) Water Sales	\$27,500	\$334,200	(\$306,700)	
Property Taxes	\$7,700	\$1,657,600	(\$1,649,900)	
IV Dam Hydro (less fees)	\$0	\$0	\$0	
Other Revenue	\$78,100	\$716,000	(\$637,900)	
Shared Services Revenue	\$63,300	\$300,000	(\$236,700)	
YSGA Reimbursements	\$0	\$275,000	(\$275,000)	
Interest	\$2,000	\$20,000	(\$18,000)	
Other	\$12,800	\$121,000	(\$108,200)	
TOTAL REVENUE	\$134,300	\$2,792,300	(\$2,658,000)	

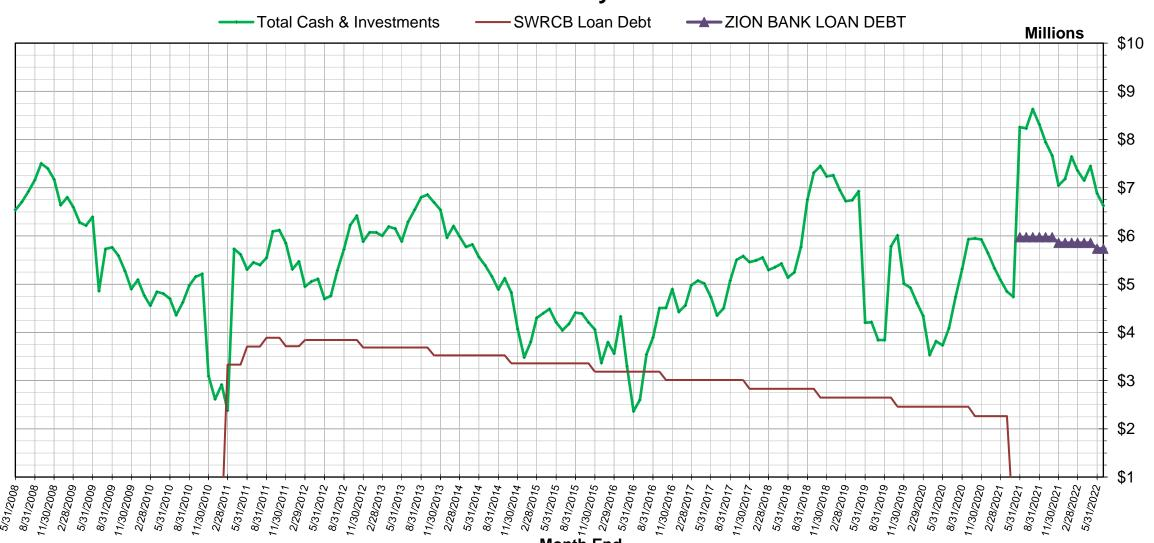
Key Expense Drivers	Year-to-Date	Budget	Difference	
Transmission and Distribution (O&M)	\$125,000	\$1,060,200	(\$935,200)	
General Administration	\$305,300	\$2,147,200	(\$1,841,900)	
Other Expenses	\$474,300	\$2,652,700	(\$2,178,400)	
TOTAL EXPENSES	\$904,600	\$5,860,100	(\$4,955,500)	

Preliminary Financial Report



Preliminary Financial Report

Cash History



Capital Improvement Program

Planning for Capital Jobs

Capay Dam Alternatives Assessment

- Reliable, cost-effective solution with same operational flexibility
- Proposals for Replacement Alternatives Analysis (2/3 received)
- Quotes from HTE Engineering and Obermeyer for Cost of Installation of Replacement Bladder
- Reviewed Proposals with Infrastructure Committee on 3/30

FY 22/23 Planning Activities Related to Large Capital Jobs

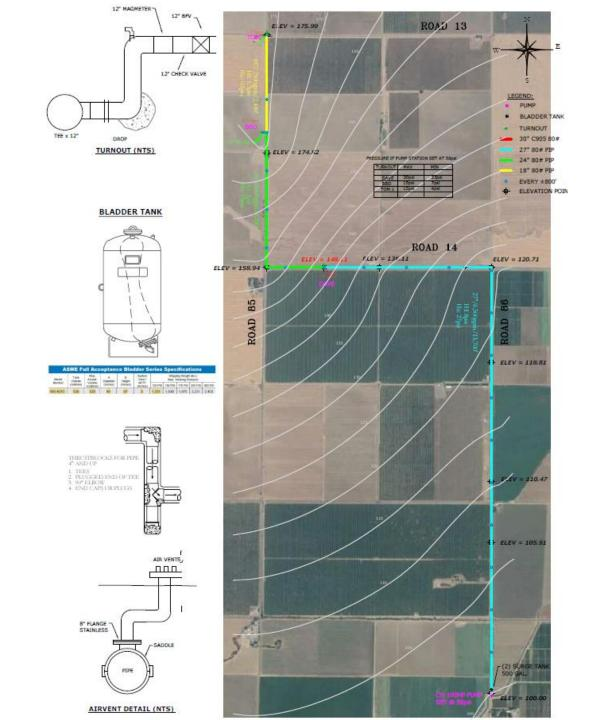
Hungry Hollow Canal – Pipeline Extension Project



Discussion of FY 22/23 Planning Activities Related to Large Capital Jobs

- [−] Indian Valley Reservoir 60" Hollow-Jet Valve Rebuild: ~\$200k
- FERC Part12D Recommendations
 - Photogrammetric Topo Survey of Eastern Ravine: ~\$30k
 - Potential Failure Mode Analysis Investigations: ~\$100k
 - Spillway Repair Project: ~\$300k (FY 23/24)
 - Dam Seepage Monitoring: ~\$500k (FY 23/24, maybe pushback)
 - Penstock and Spillway Gates Recoating Project: ~\$800k (FY 24/25)

Update on Hungry Hollow Canal Pipeline Extension Project



General Activities (June 8-July 5)

PROJECTS:

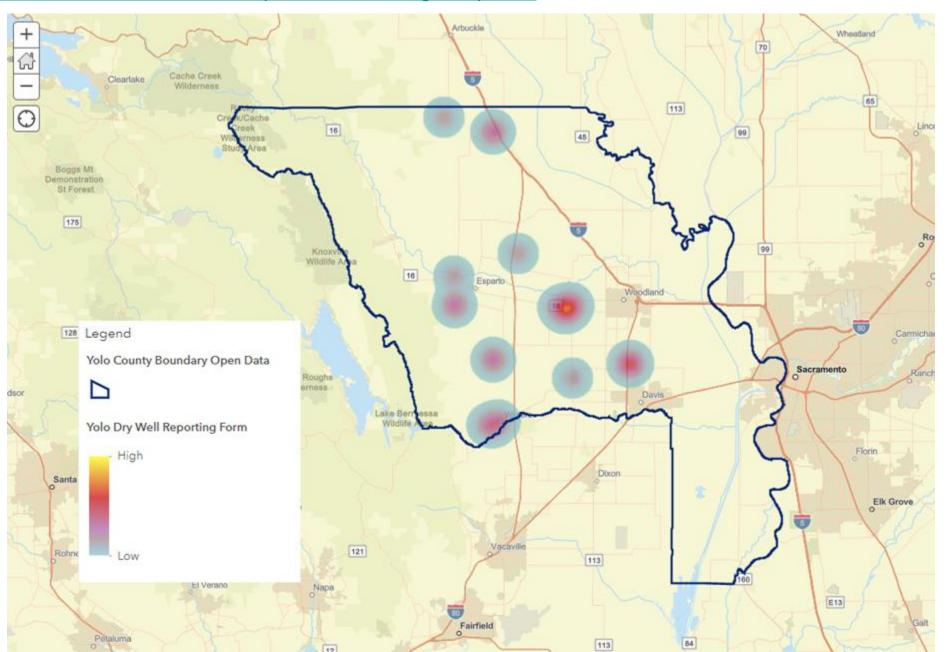
- Maintenance on Canal System and Various Private Jobs
 - Creek Spraying for CCC and Chipper Program for Yolo RCD
- LWA Assessment of Long-Term Funding Opportunities
- Cache Creek Dam Power Pole Inspection
- FERC Part 12D Updated Regulations / PFMA Investigations for IVR
- Capital Projects small infrastructure projects and USBR WaterSMART Grant
- Paradise Valley Littoral Rights Review
- Weed Management (MERCSA, NDM and Wild Wings CSAs, Madison and Knights Landing CSDs)
- Drought Assistance Dry well checks (Contract with Yolo County OES)
- YSGA Outreach; Well Permitting Procedures; GSP Grant Management; Groundwater Monitoring Program Improvements; Grant Opportunities; Neighboring Subbasin Coordination; Grey Area Projects and Outreach
- Shared services opportunities: Cacheville CSD (part-time GM), private jobs, spraying, etc.
- Voluntary Agreement Process/Dry Year Scenario Planning
- Grant Opportunities Review of Solicitation Packages
- Wild Wings CSA and Madison/Knights Landing/Cacheville CSDs Groundwater Assistance and Drought Contingency Planning
- Encroachment Permits, Easement Research, Misc. Water Rights Investigations

General Activities (June 8-July 5)

OUTREACH:

- 1. YCFB's Young Farmers & Ranchers Meeting (June 8)
- 2. WRATC Ad Hoc Drought Task Force (June 9)
- 3. YCFB / YSGA Workshop (June 9)
- 4. YSGA: Hungry Hollow Area Groundwater Subcommittee Meeting (June 9)
- 5. WRA / YSGA Executive Committees' Meetings (June 13)
- 6. NCWA: Groundwater Task Force Meeting (June 13)
- 7. NCWA's Coordination Task Force Meeting (June 14)
- 8. Interview with Ricardo Amon (June 15)
- 9. ACWA Legislative Committee (June 20)
- 10. NCWA Voluntary Updates, Coordination Meeting (June 20)
- 11. WRA / YSGA Board of Directors Meetings (June 20)
- 12. YSGA: Hungry Hollow Area Community Town Hall Meeting (June 22)
- 13. YCFB / YSGA SGMA Public Workshop (June 28)
- 14. RD 108's 150th Celebration (June 29)
- 15. County / Farm Bureau Coordination Meeting (July 5)
- 16. NCWA Voluntary Updates, Coordination Meeting (July 5)

June 28, 2022 Board of Supervisors Drought Update



Dry Well Reporting:

Well Type	# Wells
Household	11
Small Business	1
Cemetery	2
Fire Department	1
Other	1

YSGA UPDATE

YSGA 2022 Q3 Activities

- Well Permitting Process
- GSP Implementation Special Projects Advisor
 - Management Area Advisory Committees
 - Reconsideration of Voting and Fees
 - WRA Merger into YSGA
 - Prioritizing projects / preparing grant applications
- Ad Hoc Drought Contingency Planning Committee Meeting (mid- to late-July)
 - Groundwater Communications Plan
 - Local planning strategies; MA for drought conditions; coordination with Yolo County (well permitting procedures)
- FY 2021 Audit
- WRA TC Ad Hoc Drought Task Force Meetings (SB 552: Drought/Water Shortage Planning)

Upcoming Meetings & Events

- 1. Meeting with State Water Board to Discuss Water Availability Analysis (July 7)
- 2. WRATC Ad Hoc Drought Task Force (July 8)
- 3. YSGA: Meeting with DWR to Discuss Technical Support Services (New Monitoring Well) (July 12)
- 4. Introductions to New County CAO Gerardo Pinedo (July 13)
- 5. CII Board Meeting (July 14)
- 6. NCWA VA Updates Coordination Meeting (July 18)
- 7. California Water Data Consortium Meeting to Discuss Yolo Accounting Platform (July 20)
- 8. WRA / YSGA Executive Committees' Meetings (July 25)
- 9. ACWA Water Management Committee Meeting (July 26)
- 10. Yolo County Fire Safe Council (July 27)
- 11. County / Farm Bureau Coordination Meeting (August 1)
- 12. NCWA Bay-Delta Task Force Meeting (August 1)
- 13. NCWA Coordination Meeting (August 9)
- 14. Woodland Chamber Water Committee Meeting (August 10)
- 15. CSDA Annual Leadership Conference (August 22-25)
- 16. Yolo Land Trust's A Day in the Country: River Garden Farms (September 25)

General Discussion

Opportunity for Board Members to ask questions for clarification, provide information to staff, request staff to report back on a matter, or direct staff to place a matter on a subsequent agenda.

Payment of Bills

Consider the approval and payment of the bills (Checks #61347-61355)

Check	Check Amount	Vendor Name		Check Date		
Number		Invoice Number	Invoice Date	Description In	voice Amount	
201017	A40.000.47			7/5/00		
061347	\$40,999.17	ACWA / JPIA Employee 0687814 JULY 2022	7/1/22	7/5/22 MONTHLY MEDICAL, VISION, LIFE, EAP	40,999.17	
061348	\$12,321.54	ACWA / JPIA - Insurance	Payments	7/5/22		
		WC 2022 QTR 2	6/30/22	WORKERS COMP QTR 2022-2	12,321.54	
061349	\$29,514.92	Briggs Manufacturing		7/5/22		
		20220439	5/23/22	18" & 24" ADS N-12 WT ASTM BELL & GASKET	22,389.08	
		20220536	6/21/22	PO6637 48"X96"TAIL WALL,STILLING WELL,	7,125.84	
061350	\$6,658.75	ECORP Consulting, Inc.		7/5/22		
		96705	6/7/22	BIOLOGICAL ASSESSMENT	4,837.50	
		96853	6/22/22	BIOLOGICAL ASSESSMENT	1,821.25	
061351	\$3,992.30	Integral Networks, Inc.		7/5/22		
		30860	7/1/22	PO6522 INTEGRAL COMPLETE MANAGED SERVICE	3,992.30	
061352	\$13,208.48	Interstate Oil Company		7/5/22		
		T587595-IN	6/29/22	PO6654 1370GAL GAS, 820GAL DIESEL	13,208.48	
061353	\$6,038.75	Larsen Wurzel & Associa	ates, Inc.	7/5/22		
		2115000-0522	6/16/22	5/1 - 5/31/22 TASK 1.1 & TASK 1.2	6,038.75	
061354	\$11,850.72	Pacific Gas & Electric Co	ompany	7/5/22		
		1269628018-4 JUN22	6/28/22	1615 COTTONWOOD ST METER# 1010026799 Reimburseab	ble 11,850.72	
061355	\$10,000.00	UC Davis Cashiers Office	e	7/5/22		
		01-54543465	7/31/19	AGREEMENT A43704 IVR SURVEY	10,000.00	
	¢ 424 504 0				¢ 124 504 62	
	\$ 134,584.6	3			\$ 134,584.63	

Closed Session: Bay-Delta

Conference with legal counsel for existing administrative proceeding and anticipated litigation/significant exposure to litigation pursuant to Government Code 54956.9, subsections (d)(1) and (d)(2) – State Water Resources Control Board Bay/Delta Plan update proceeding.

Closed Session Report

Adjourn